VieVS User-Workshop 2018

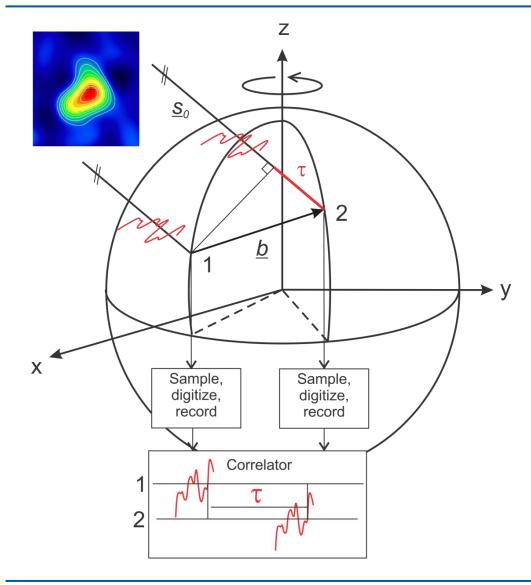
Introduction to VLBI - A Vienna Perspective

Johannes Böhm



TU Wien Department of Geodesy and Geoinformation Research Area Higher Geodesy

VLBI – How does it work?



$$\tau = -\frac{\underline{b} \cdot \underline{s}_0}{c} = t_2 - t_1$$

- Terrestrial ReferenceFrame (via baselines)
- Celestial Reference
 Frame (via source
 positions)
- Earth orientation parameters (EOP)

 \succ



TU Wien

Department of Geodesy and Geoinformation Research Area Higher Geodesy

- Scheduling
- Observation and file transfer
- Correlation and fringe-fitting
- Ambiguity resolution and ionosphere calibration
- Reduction of observations (o-c) and partials
- Parameter estimation (least squares)
 - Single session solutions
- Global solutions





Scheduling

- At any instant, different subsets of antennas will be observing different sources
- Different integration and slewing times need to be considered
- Various optimisation criteria
- Generation of vex/skd files



Scheduling

- Most geodetic schedules are generated with SKED (Vandenberg 1999)
- VieVS (Sun et al. 2014) has been successfully used, in particular for AUA sessions
 - It is equipped now with a satellite scheduling tool (Hellerschmied 2018)
- We are moving to VieSched++ (Schartner 2018)





Observations

- Stations take the vex/skd files and drudge them
- Observational data are available in mark4 format
- E-transferred with Jive5ab, e.g., to VSC-3



Hobart



Correlation and fringe-fitting

- Done on the Vienna Scientific Cluster VSC-3(4) (Gruber 2018)
- DifX for correlation
- HOPS/fourfit and PIMA for fringe-fitting
- Output are vgosDB files





Ambiguity resolution and ionosphere calibration

- Due to bandwidth synthesis, ambiguities might be present in the observations and have to be removed
- Ionosphere calibration based on two frequencies (X and S)
- Currently done with Solve, but we are working on a VieVS tool



Reduction of observations and partials

- Determination of reduced observed delays (c) following the IERS and IVS Conventions
- A priori station and source coordinates
 - e.g., from ITRF2014 and ICRF3
 - Corrections to station coordinates
 - Solid Earth tides
 - Ocean tidal loading
 - Atmosphere loading
 - Thermal deformation, etc.



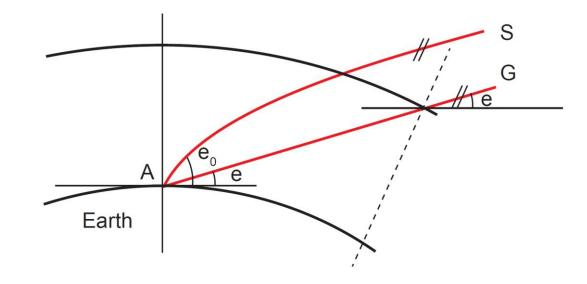
- A priori EOP
 - e.g., IERS 14 CO4 or Finals (with predictions)
 - Celestial Pole Offsets, polar motion, UT1-UTC
 - Corrections to daily Earth Rotation Parameters (ERP)
 - Ocean tides, etc
- Relativistic modelling
 - Following IAU Resolutions and IERS Conventions (Consensus model by Eubanks, 1991)



Reduction of observations and partials

- Troposphere delays
- Zenith delay times mapping function

 $\Delta L(e) = \Delta L_h^z \cdot mf_h(e) + \Delta L_w^z \cdot mf_w(e)$





Reduction of observations and partials

- Troposphere delays
- Gradients

 $\Delta L(a, e) = \Delta L_0(e) + mf_h(e) \cdot \cot(e) \cdot [G_n \cos(a) + G_e \sin(a)]$



Parameter estimation

- Least squares methods minimize the squared sum of weighted residuals
 - Classical Gauß-Markov model
 - Kalman Filter
 - Collocation



Single session solution

Observations equations (real and pseudo observations = constraints)

$$A \cdot dx = l + v \text{ or } \begin{bmatrix} A_{ro} \\ A_{po} \end{bmatrix} \cdot dx = \begin{bmatrix} l_{ro} \\ l_{po} \end{bmatrix} + \begin{bmatrix} v_{ro} \\ v_{po} \end{bmatrix}$$

• Weight matrix

$$P = \left[\begin{array}{cc} P_{ro} & 0\\ 0 & P_{po} \end{array} \right]$$



TU Wien Department of Geodesy and Geoinformation Research Area Higher Geodesy

- Auxiliary parameters
 - Clocks (quadratic functions plus piecewise linear offsets; reference clock)
 - Zenith wet delays and gradients
- Clock breaks
- First and main solution
- Piecewise linear offsets at e.g. integer hours
 - Allows combination with other space geodetic techniques at normal equation level
- Results as SINEX file



Global solution

- Global VLBI solutions from a (large) number of single solutions
 - E.g., for station and source coordinates
- Often, auxiliary parameters and EOP are reduced (= implicitly estimated)



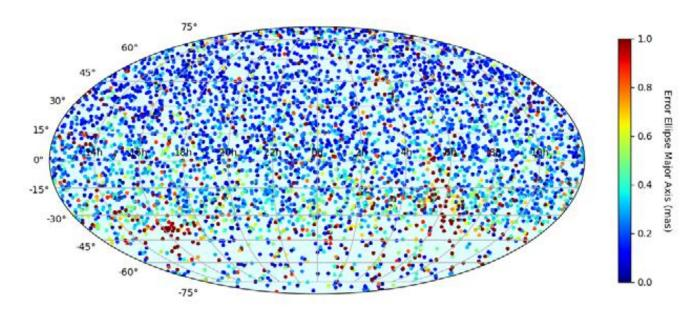
Global solution

- Conditions to prevent N matrix from being singular
- Free networks need a datum
 - Rank deficiency is six (scale is defined by observations)
- NNR/NNT usually applied on a priori TRF
 - in case of longer time spans also NNR-rate/NNT-rate
- Episodic changes need to be considered (instrumental changes, Earthquakes)



VieVS VLBI Products

- Contribution to ITRF2014
- Contribution to ICRF3
- Ongoing: submission of EOP to IVS/IERS
 - Sorting out (final issues)
- Many scientific investigations





TU Wien Department of Geodesy and Geoinformation Research Area Higher Geodesy

Future VLBI activities in Vienna

- Become operational IVS Analysis Center with BEV contributing to ITRF, ICRF, and EOP
- Take on more work load from the IVS in terms of correlation (on VSC-4) and scheduling
- Set up complete data flow with VieVS
 - Do ambiguity resolution and ionosphere calibration



BEV – Bundesamt für Eich– und Vermessungswesen





Future VLBI activities in Vienna

- Look into fringe-fitting in VieVS
- Do VGOS scheduling, correlation, fringe-fitting and analysis





- Continue VLBI observations to satellites and spacecraft and other artificial objects in space
- Kalman Filter or Square Root Information Filter
- Imaging (via PIMA by Hana?)

